Highway Agency Stormwater Pollution Prevention Plan

SPPP Table of Contents

SPPP Form 1 – SPPP Team Members (Permit cite IV.A.1.d. and IV.A.2.a.i.)	3
SPPP Form 2 – Revision History (Permit cite IV.A.2.)	4
SPPP Form 3 – Public Involvement and Participation Including Public Notice (Perm IV.B.1.)	5
SPPP Form 4 – Public Education and Outreach (Permit cite IV.B.2.)	6
SPPP Form 5 – Post-Construction Stormwater Management in New Development Redevelopment Projects (Permit cite IV.B.4.)	
SPPP Form 6 – Regulatory Mechanisms (Permit cite IV.B.5.a.)	
SPPP Form 7 – Litter Pick-Up Program (Permit cite IV.B.5.b.i.)	9
SPPP Form 8 – Street Sweeping (Permit cite IV.B.5.b.ii-iv.)	10
SPPP Form 9 – Herbicide Application and Roadside Vegetative Waste Managemen cite IV.B.5.b.xii.)	· · · · · · · · · · · · · · · · · · ·
SPPP Form 10 – Maintenance Yards and Other Ancillary Operations (Permit cite IV.	B.5.c.) 12-15
SPPP Form 11 – Storm Drain Inlets (Permit cite IV.B.5.b.v-vi and IV.B.5.b.ix-xi)	16
SPPP Form 12 – Catch Basins (Permit cite IV.b.vii-viii)	17
SPPP Form 13 – Employee Training (Permit cite IV.B.5.d)	
SPPP Form 14 – Mapping Outfall Pipes and Stormwater Facilities (Permit cite IV.B.6. and IV.C.1)	
SPPP Form 15 – Outfall Pipe Inspections (Permit cite IV.B.6.c.)	20
SPPP Form 16 – Stormwater Facilities Inspection and Maintenance (Permit cite IV.C.)	2) 21
SPPP Form 17 – Total Maximum Daily Load (TMDL) Information (Permit cite IV.C.3	5.) 22
SPPP Form 18 – Additional Measures and Optional Measures (Permit cite IV.D. and IV	T.E.) 23
SPPP Form 19 – Shared or Contracted Services (Permit cite IV.A.3.)	24

ATTACHMENT A - OUTFALL AND DRAINAGE AREA MAP

Stormwater Program Coordinator (SPC)				
Print Name and Title				
Office Phone # and Email				
	albert.fralinger@drba.net			
Signature and Date	Albert Fralinger Date: 09/09/2021			
	-			
	ent Project Stormwater Management Review water management reviewers on Form 13.			
Print Name and Title/Affiliation				
Print Name and Title/Affiliation				
That Name and The Attination				
Print Name and Title/Affiliation				
Print Name and Title/Affiliation				
Print Name and Title/Affiliation				
That Name and The Attination				
	eam Members			
Print Name and Title/Affiliation				
Print Name and Title/Affiliation				
Print Name and Title/Affiliation				
Print Name and Title/Affiliation				

SPPP Form 1 – SPPP Team Members

Revision	SPC	SPPP Form	Reason for Revision
Date	Initials	Changed	

SPPP Form 2 – Revision History

SPPP Form 3 – Public Involvement and Participation Including Public Notice

Website where the Stormwater Pollution	
Prevention Plan (SPPP) is posted online:	
Physical Location and/or website where	
records of public notices, meeting dates,	
minutes, etc. are kept:	
Describe how the permittee complies with appli	icable state and local public notice
requirements when providing for public particip	pation in the development and implementation
of its MS4 stormwater program:	

SPPP Form 4 – Public Education and Outreach

This is only required for Highway Agencies that own or operate rest areas and/or service areas.

5 Point System: Each year, Highway Agencies that own or operate rest areas and/or service areas must conduct activities related to educating the public on stormwater pollution prevention. Sample activities include posting stormwater information on their website or social media, running local ads, posting signs at green infrastructure sites, posting stormwater signs, billboards, or murals at rest/service areas, presenting a stormwater related display or materials at rest/service areas, and providing pet waste bags at rest/service areas.

Permittees must earn at least 5 points as described in Attachment B of the permit. Describe how you are meeting the minimum 5-point requirement.

Records: Indicate where public education and outreach records are maintained.

SPPP Form 5 – Post-Construction Stormwater Management in New Development and Redevelopment Program

Major Development: How does the permittee define 'major development'?

Approval Process: Describe the process for reviewing and approving major development project applications for compliance with the stormwater management rules at N.J.A.C. 7:8 et seq. Attach a flow chart if available. Provide the location of the mitigation plan (if one exists) to allow for alternative locations or designs.

Records: Indicate the location of approved applications for major development projects.

Regulatory Mechanism	Date of Adoption	Website	Entity Responsible for Enforcement
1. Pet Waste Control Permit cite IV.B.5.a.i.			
2. Wildlife Feeding Control Permit cite IV.B.5.a.ii.			
3. Litter Control Permit cite IV.B.5.a.iii.			
4. Improper Disposal of Waste Permit cite IV.B.5.a.iv.			
5. Illicit Connection Prohibition Permit cite IV.B.5.a.vii.			
Records: Indicate the location of record and related enforcement actions.	ords associated v	with the regulatory n	nechanisms above

SPPP Form 6 – Regulatory Mechanisms

Roadside Clean-up: Describe the program and schedule for roadside clean-up of trash and debris.

Rest/Service Area Trash/Recycling Collection: For Highway Agencies that own or operate rest/service areas, describe the program and schedule for regular collection of trash from litter and recycling receptacles at those locations.

Records: Indicate the location of records, including the dates and amount of materials collected from roadside clean-ups.

Street Locations: Attach a map or describe the location of all streets and paved parking lots that are owned or operated by the permittee.

- a. Indicate which segments of limited-access roads have storm drain inlets or discharge directly to surface water.
- b. Indicate which segments of non-limited-access roads have storm drain inlets or discharge directly to surface water.
- c. Indicate which segments of roads do not have storm drain inlets or do not discharge directly to surface water.

Schedule: Describe the sweeping schedule for all streets and paved parking lots that are owned or operated by the permittee.

Records: Indicate the location of records, including sweeping dates, areas swept, number of miles swept, and total amount of materials collected each month.

SPPP Form 9 – Herbicide Application and Roadside Vegetative Waste Management

Herbicide Application Management: Describe the program for ensuring the proper application of herbicides. Include details about how the permittee ensures that herbicides are not washed into waters of the State and how they prevent erosion caused by de-vegetation.

Roadside Vegetative Waste Management: Describe the program for ensuring that wood waste and yard trimmings generated by the permittee are not blown or deposited into stormwater facilities, e.g., storm drain inlets and basins.

Wood waste and yard trimmings include the following: tree parts, brush, wood chips, leaves, untreated/unpainted lumber, and grass clippings.

SPPP Form 10 – Maintenance Yards and Other Ancillary Operations

Complete a separate Form 10 for each yard/location. This includes but is not limited to all maintenance yards, impound yards, fueling locations, and yard trimming/wood waste management sites.

1. Address of maintenance yard or ancillary operation.
2. List all materials that are exposed to stormwater which could be a source of pollutants in a stormwater discharge. Indicate what type of container the materials are in, if they are covered, what they are placed upon, and if the area is graded or contained by berms. This includes, but is not limited to, raw materials, intermediate products, final products, waste materials, by-products, fuels, lubricants, solvents, and detergents. For example, brine, fertilizer, used oil, refuse containers, etc.
3. List all machinery that is exposed to stormwater which could be a source of pollutants
in a stormwater discharge.

4. Describe the procedures for cleaning spills and disposing of clean-up waste. Indicate		
the location of materials used for cleaning, e.g., kitty litter, sawdust, etc.		
5. For each category below, describe the best management practices in place to ensure		
compliance with all requirements in the permit.		
a. Fueling Operations		
b. Discharge of Stormwater from Secondary Containment		

с.	Vehicle Maintenance
d.	On-Site Equipment and Vehicle Washing/Wastewater Containment
	See permit for certification and log forms for Underground Storage Tanks.
e.	Salt and De-icing Material Storage and Handling

f.	Aggregate 1	Material	and Cor	nstruction	Debris	Storage

g. Street Sweepings, Catch Basin Clean Out, and Other Material Storage

h. Yard Trimmings and Wood Waste Management

Records: Indicate the location of inspection logs and tracking forms associated with this maintenance yard or ancillary operation, including documentation of conditions requiring attention and remedial actions that have been taken or planned. Documentation should include the date and time of inspection, the name of the person conducting the inspection, and relevant findings.

SPPP Form 11 – Storm Drain Inlets

Storm drain inlets are the point of entry into the storm drain system.

Inspections: Describe the program and frequency of inspections, cleaning, and maintenance			
of storm drain inlets that are owned or operated by the permittee.			
Design and Retrofitting: Describe how the permittee ensures that the current design			
standards for storm drain inlets (specified in permit Attachment C) are incorporated in			
development projects. Also describe how the permittee ensures that retrofitting of storm drain			
inlets is completed when required.			
Labeling: Describe the inspection and label maintenance plan on storm drain inlets that do not			
have permanent wording cast into the design.			
Records: Indicate the location of records that include storm drain inlet locations, inspection			
dates, observations, and maintenance/repairs performed, if applicable.			

SPPP Form 12 – Catch Basins

Catch basins are the cistern, vault, chamber or well that is usually built along a street as part of the storm sewer system to capture sediment, debris and pollutants.

Inspections: Describe the program for inspections of catch basins that are owned or operated by the permittee.

Cleaning and Maintenance: Describe when a catch basin must be cleaned. The program must include procedures for cleaning, and shall be implemented as frequently as necessary to ensure, at a minimum, that sediment, trash, or other debris is removed as necessary to control it from entering the waters of the State, to eliminate recurring problems and maintain proper function.

Records: Indicate the location of records that include catch basin locations, inspection dates, observations, amount of materials collected in wet tons and maintenance/repairs performed, if applicable.

	Торіс	Frequency	Office/Entity Responsible for Training
1.	Maintenance Yard/Ancillary		
	Operations		
2.	Stormwater Facility		
	Maintenance		
3.	SPPP Training &		
	Recordkeeping		
4.	Street Sweeping		
5.	Illicit Connections & Outfall		
	Mapping		
6.	Outfall Stream Scouring		
7.	Waste Disposal Education		
8.	Regulatory Mechanisms		
9.	Construction Activity/Post-		
	Construction Stormwater		
	Management in New		
	Development and		
	Redevelopment		
			ing sign in sheets, dates, and agendas or
de	scription for each topic for empl	oyee training.	

SPPP Form 13 – Employee Training

Stormwater Management Reviewer Training: Indicate the names of all individuals who review the stormwater management design for development and redevelopment projects on behalf of the permittee. Indicate the dates on which these individuals attended the required NJDEP training course.

SPPP Form 14 – Mapping Outfall Pipes and Stormwater Facilities

Visit <u>https://www.nj.gov/dep/dwq/msrp_map_aid.htm</u> for the NJ DEP free mapping application. Outfall pipe maps and stormwater facilities maps may be combined. Updates to these maps shall be submitted annually to include new or newly identified outfall pipes and stormwater facilities.

Mapping Outfall Pipes: Attach an image or provide a link to a map of the outfall pipes owned or operated by the permittee, showing the location of the end of all MS4 outfall pipes (in tidal and non-tidal receiving waters) owned or operated by the permittee which discharge to a surface water body. Include the location and name of all surface water bodies receiving discharges from those outfall pipes.

Mapping Stormwater Facilities: Attach an image or provide a link to a map of the stormwater facilities owned or operated by the permittee. Include the property boundaries of the Highway Agency maintenance yards, ancillary operations, rest areas, and service areas as well as an annotated map of roadways and thoroughfares owned or operated by the permittee. The map shall include the location and type of each stormwater facility, e.g., outfalls, inlets (constructed after Jan 1, 2020), basins, subsurface infiltration/detention systems, MTDs, green infrastructure, etc.

SPPP Form 15 – Outfall Pipe Inspections

Inspection Schedule: Describe the frequency and the program in place for inspecting outfall pipes owned or operated by the permittee.

Stream Scouring: Describe the program in place to detect, investigate and control localized stream scouring from stormwater outfall pipes.

Illicit Discharges: Describe the program in place for conducting visual dry weather inspections of outfall pipes that are owned or operated by the permittee.

Records: Indicate the location of all records related to outfall pipe inspection, including the location, inspection date, inspector name, findings, preventative and corrective maintenance performed.

If scouring is observed, records of stream scouring must include the contributing source(s) of stormwater, recommended corrective action, and a prioritized list and schedule to remediate scouring cases.

If illicit discharge is observed, record results of illicit discharge investigations and actions taken using NJDEP's form at

<u>https://www.nj.gov/dep/dwq/public_complex/pdf/PC_Illicit%20Connection%20Inspection%20Report%20Formpdf.pdf</u>. Illicit Connection Inspection Report Forms shall be submitted to the Department as an attachment to the Annual Report and Certification.

SPPP Form 16 – Stormwater Facilities Inspection and Maintenance

Inspections: Describe the program in place to inspect, clean, and maintain the stormwater facilities that are owned or operated by the permittee.

Records: Indicate the location of records related to stormwater facilities that are owned or operated by the permittee. Records must include the type of stormwater facility, location, inspection date, inspector name, findings, preventative and corrective maintenance performed.

Also indicate the location of maintenance plans related to maintenance of stormwater facilities that are owned or operated by the permittee. NJDEP provides materials to assist with this requirement at <u>https://www.nj.gov/dep/stormwater/maintenance_guidance.htm</u>.

SPPP Form 17 – Total Maximum Daily Load (TMDL) Information

Identification: List the names of the adopted TMDLs, parameters addressed, and the affected water bodies associated with any segment of surface water wholly or partially within or bordering all maintenance yards, rest areas, service area properties, and new major development projects as defined by the permittee's stormwater program.

Refer to the list of TMDL reports provided at <u>http://www.nj.gov/dep/wms/bears/tmdls.html</u>. Utilize the TMDL look-up tool at <u>https://www.nj.gov/dep/dwq/msrp-tmdl-rh.htm</u> to identify impaired water bodies at locations described above.

Strategies: Describe how the permittee uses TMDL information to prioritize stormwater facilities maintenance projects and to address specific sources of stormwater pollutants. For guidance on TMDLs, visit <u>https://www.nj.gov/dep/dwq/pdf/10-21-16-tmdl-tool-box.pdf</u>.

SPPP Form 18 – Additional Measures and Optional Measures

Additional Measures: Describe any Best Management Practice(s) and the related measurable goal or numeric effluent limitations that are expressly required by the Department to be included in the permittee's stormwater program by a TMDL.

Optional Measures: Describe any Best Management Practice(s) the permittee has developed that extend beyond the requirements of the permit that prevents or reduces water pollution.


SPPP Form 19 – Shared or Contracted Services

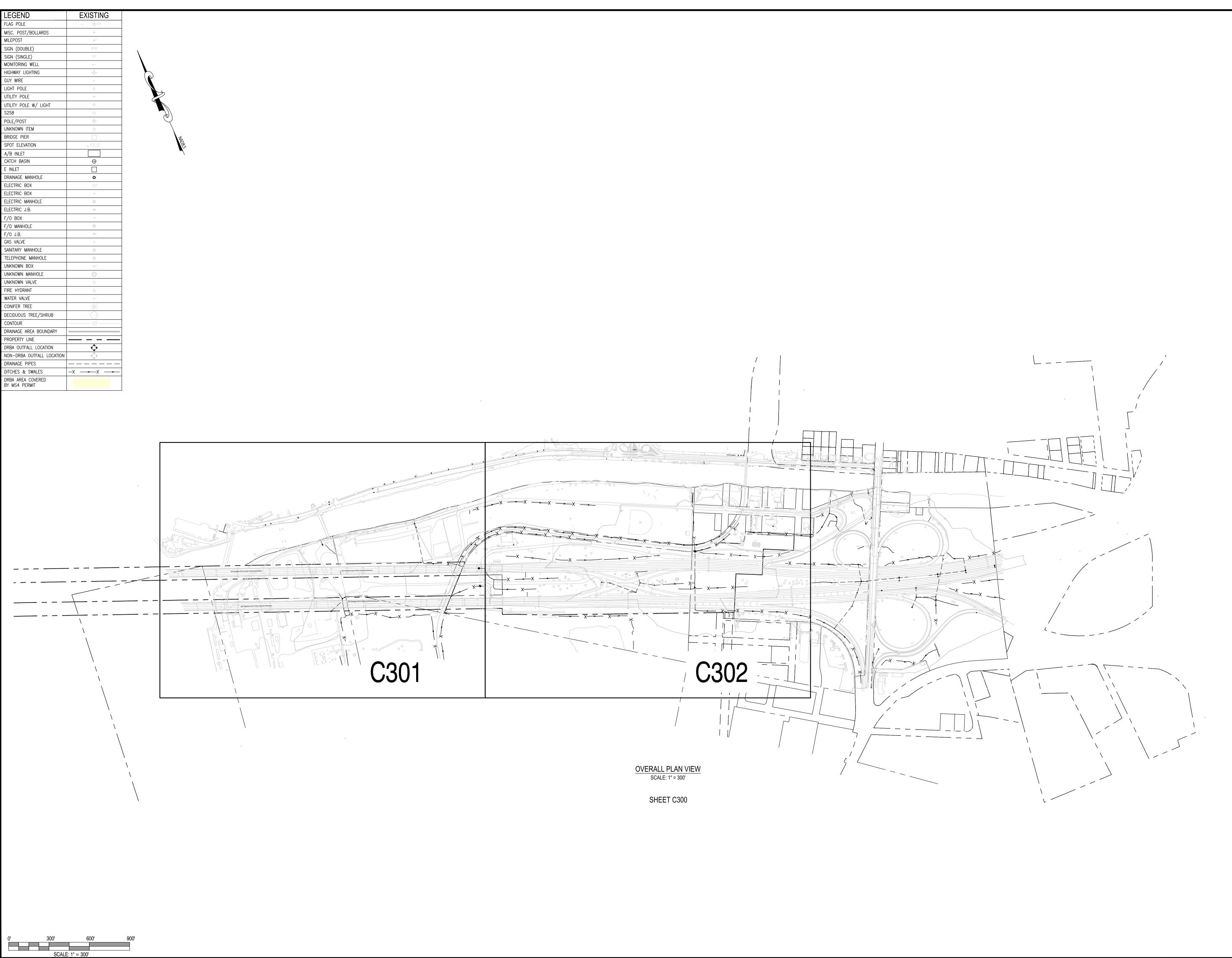
Arrangements: List the permit conditions that are satisfied through a shared or contracted service where an entity other than the permittee is implementing BMP(s) or control measure(s) on behalf of the permittee. Include the name of the responsible entity and describe the arrangements in place.

Records: The permittee is responsible for maintaining the appropriate documentation related to permit conditions, including those satisfied through shared services, in the SPPP and on the Annual Report and Certification. Indicate the physical location of the written agreements and records.

ATTACHMENT A

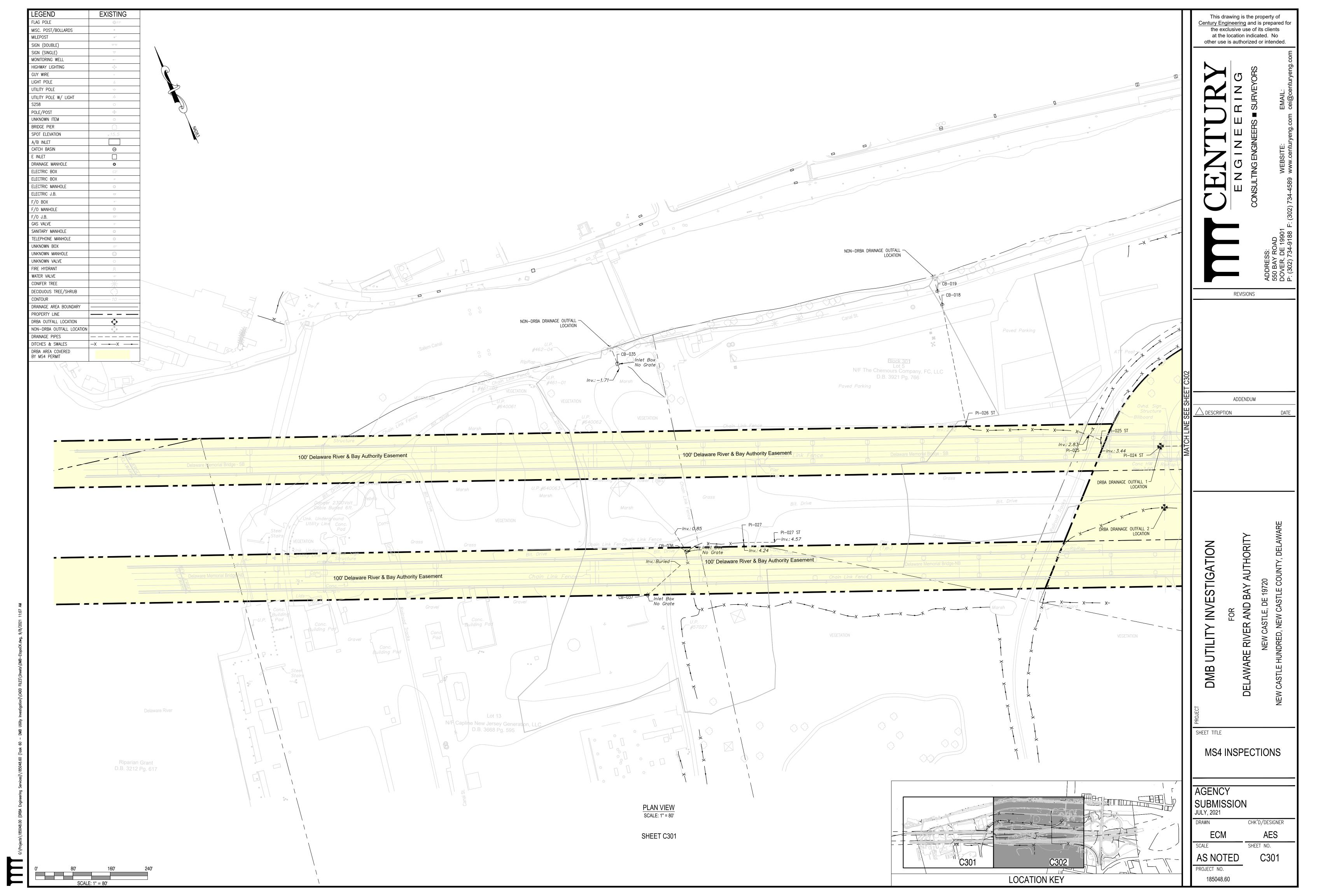
	EXISTING
FLAG POLE	-,- () FP
MISC. POST/BOLLARDS	•
MILEPOST	● P
SIGN (DOUBLE)	00
SIGN (SINGLE)	σ
MONITORING WELL	<i>∆</i>
HIGHWAY LIGHTING	<u>ە</u> يە
GUY WIRE	(
LIGHT POLE	6
UTILITY POLE	-0-
UTILITY POLE W/ LIGHT	-Ó-
S258	0
POLE/POST	
UNKNOWN ITEM	0
BRIDGE PIER	
SPOT ELEVATION	×15.5
A/B INLET	
CATCH BASIN	@
e inlet	
DRAINAGE MANHOLE	O
ELECTRIC BOX	
ELECTRIC BOX	DE
ELECTRIC MANHOLE	0
ELECTRIC J.B.	
F/O BOX	■ ^{F0}
F/O MANHOLE	0
F/0 J.B.	1 ^{r0}
GAS VALVE	0°
SANITARY MANHOLE	0
TELEPHONE MANHOLE	0
UNKNOWN BOX	
UNKNOWN MANHOLE	0
UNKNOWN VALVE	0
FIRE HYDRANT	8
WATER VALVE	0
CONIFER TREE	×
DECIDUOUS TREE/SHRUB	\bigcirc
CONTOUR	10
DRAINAGE AREA BOUNDARY	
PROPERTY LINE	
DRBA OUTFALL LOCATION	\mathbf{Q}
NON-DRBA OUTFALL LOCATION	
DRAINAGE PIPES	
DITCHES & SWALES	-XX
DRBA AREA COVERED	
BY MS4 PERMIT	

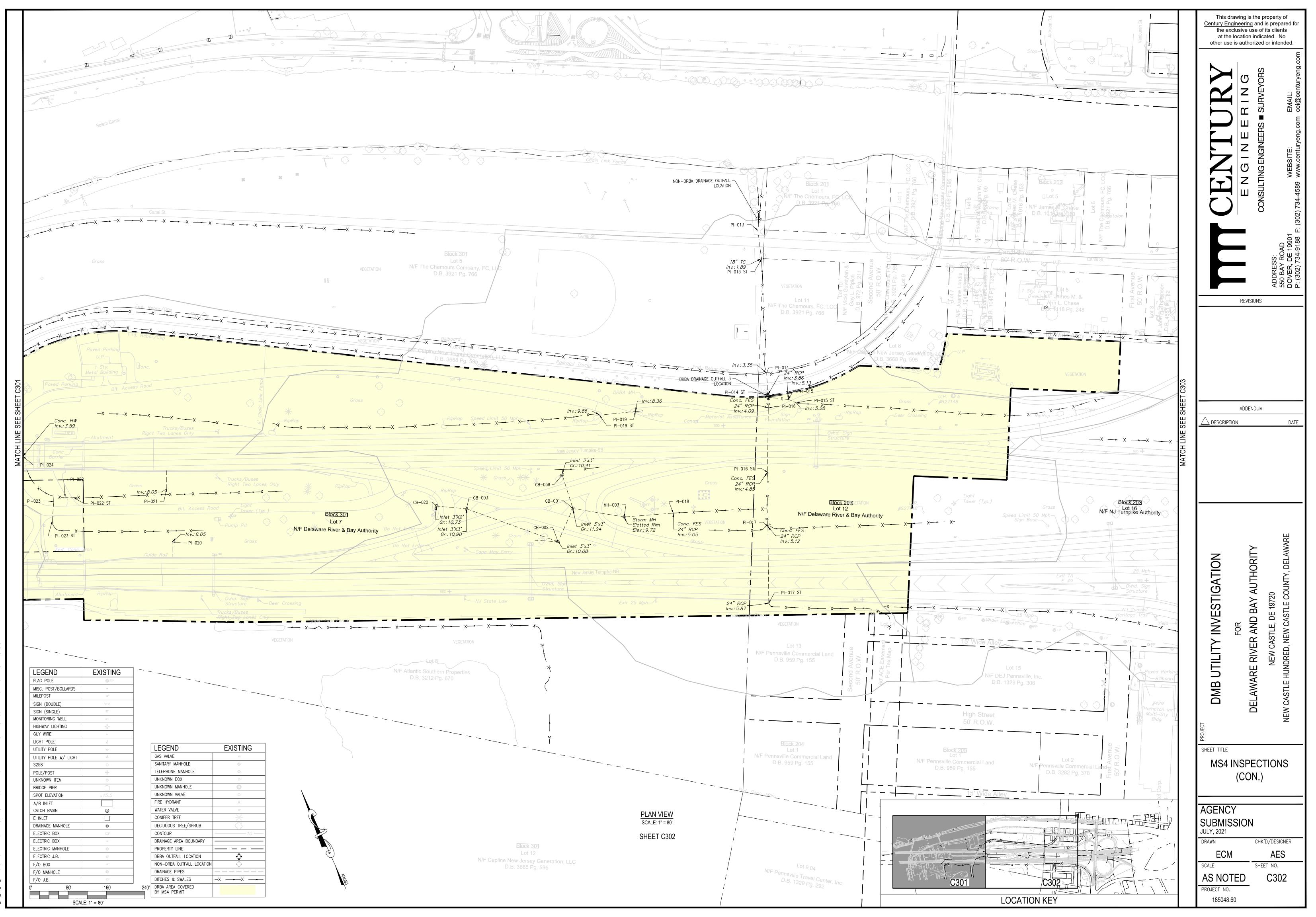




E

	This drawing is the property of <u>Century Engineering</u> and is prepared for the exclusive use of its clients at the location indicated. No other use is authorized or intended.
	ADDRESS SEBAT ROAD MADDRESS <t< th=""></t<>
	ADDRESS: 550 BAY ROAD DOVER, DE 19901 P: (302) 734-9188 F:
x	
MATCH LINE SEE SHEET C30'	ADDENDUM
MATC	
	DIND UTILITY INVESTIGATION FOR DELAWARE RIVER AND BAY AUTHORITY NEW CASTLE, DE 19720 NEW CASTLE HUNDRED, NEW CASTLE COUNTY, DELAWARE
	SHEET TITLE MS4 INSPECTIONS OVERALL PLAN VIEW
	AGENCY SUBMISSION JULY, 2021 DRAWN CHK'D/DESIGNER
	ECM AES SCALE SHEET NO. AS NOTED C300





E